

2017 Greater Los Angeles Homeless Count Results

Prepared for LA County HIV Commission

JuHyun Sakota Manager, Data and Research

December 14, 2017

Agenda

Introducing LAHSA

Introduction: Homeless Count

Methodology: Surveys

Data: HIV and Homelessness

Q&A

Introducing LAHSA

- City+County Joint Powers Authority
- To support, create, and sustain solutions to homelessness in LA County by providing leadership, advocacy, planning, and management of program funding.
- Los Angeles Continuum of Care (LA CoC) lead agency



Introduction: Homeless Count

Why We Count

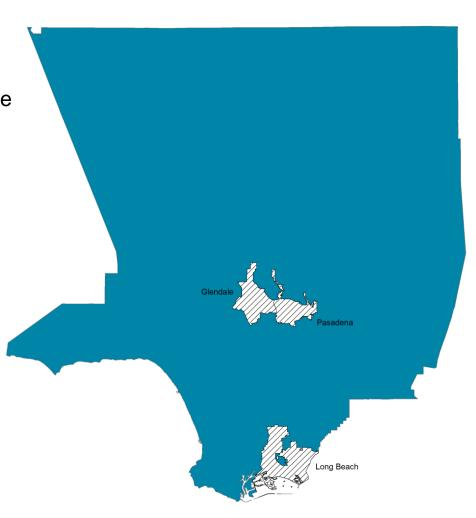
The Greater Los Angeles Homeless Count

- Gives a snapshot (or Point-In-Time Count) of homelessness in LA
- Answers key questions about homelessness in LA
 - How many people?
 - What are the demographics?
 - What is the distribution across the County?
 - Where are people experiencing homelessness staying?

The Point-In-Time Count is mandated by the U.S. Department of Housing and Urban Development.

Where We Count

- Los Angeles Continuum of Care (CoC)
 - 100% Census Tract Coverage (Street Count)
- Street Locations
 - Metro Lines
 - County Parks
 - Riverbeds
- Shelter Types
 - Emergency Shelters
 - Transitional Housing
 - Safe Havens
- LA CoC excludes Pasadena,
 Glendale, Long Beach



When We Count

- Annually
- Last 10 days of January
- Street Count, January 24—January 26, 2017 by Service Planning Area (SPA)
 - SPAs 2, 3, 7January 24
 - SPAs 5, 8 January 25
 - SPAs 1, 4, 6January 26

Who We Count

Persons who meet HUD's definition of literal homelessness

Unsheltered

"An individual/family whose primary nighttime residence is public/private place not designed for or ordinarily used as a regular sleeping accommodation for human beings."

Sheltered

"An individual/family living in a supervised publicly or privately operated shelter designed to provide temporary living arrangement."

Emergency Shelters
Transitional Housing
Safe Havens
Emergency Hotel/Motel Voucher

24 CFR 578.3 of the Homeless Definition Final Rule

How We Count



Total Homeless Population



Single Adult



Adult Families



Transition Age Youth (18 to 24)



Young Families



Unaccompanied Minors

Unsheltered

Street Count

Demographic Survey

Youth Count / Demographic Survey

Sheltered

Shelter Count

Shelter Intake Survey

Demographic Survey

Survey of persons experiencing unsheltered homelessness
Census Tract based two-stage sampling (probability/random sampling)

- January March 2017
- 415 out of 2,160 census tracts were selected
- Survey attempts were made in 387 census tracts
- n = 4,808

Findings: Homeless Count

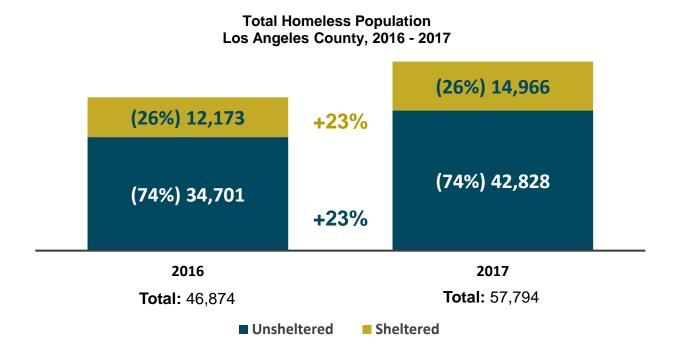
2017 Los Angeles County Results

57,794 People experiencing homelessness on a given night

Geography: LA County

Population: Total (Sheltered and Unsheltered)

23% Increase from 2016 total of 46,874



Los Angeles County also includes Glendale, Long Beach, and Pasadena CoCs

2017 Los Angeles County Findings by SPAs

Geography: LA County

Population: Total (Sheltered and Unsheltered)

Service Planning Area	2016 Total	2017 Total	% Change
1- Antelope Valley	3,038	4,559	+50%
2- San Fernando Valley	7,334	7,627	+4%
3- San Gabriel Valley	3,142	4,127	+31%
4- Metro LA	11,860	15,393	+30%
5- West LA	4,659	5,511	+18%
6- South LA	7,459	9,243	+24%
7- East LA County	3,469	5,189	+50%
8- South Bay	5,913	6,145	+4%
Totals	46,874	57,794	+23%

Los Angeles County also includes Glendale, Long Beach, and Pasadena CoCs

People Placed into Housing

Geography: LA CoC

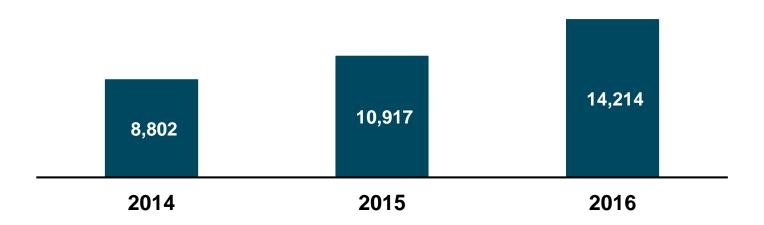
Population:
Total
(Sheltered and
Unsheltered)

14,214 People moved out of homelessness into Permanent Housing in 2016

30% Increase from 2015

61% Increase from 2014

Total Housing Placements, Los Angeles Continuum of Care, 2014 - 2016



LA CoC excludes Glendale, Pasadena, and Long Beach CoCs

Demographic Characteristics

Age

Race/Ethnicity

Gender

Sexual Orientation

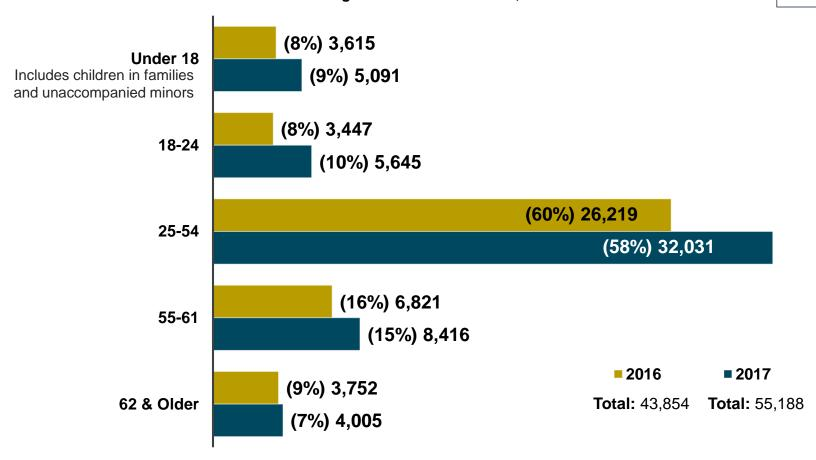
Health Conditions

Age

Geography: LA CoC

Population: Total (Sheltered and Unsheltered)

Total Homeless Population by Age Los Angeles Continuum of Care, 2016 - 2017



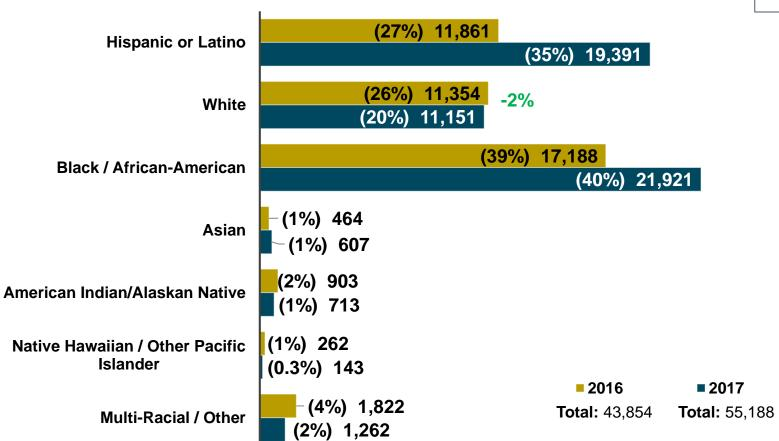
LA CoC excludes Glendale, Pasadena, and Long Beach CoCs

Race and Ethnicity

Total Homeless Population by Race and Ethnicity Los Angeles Continuum of Care, 2016 - 2017



Population: Total (Sheltered and Unsheltered)



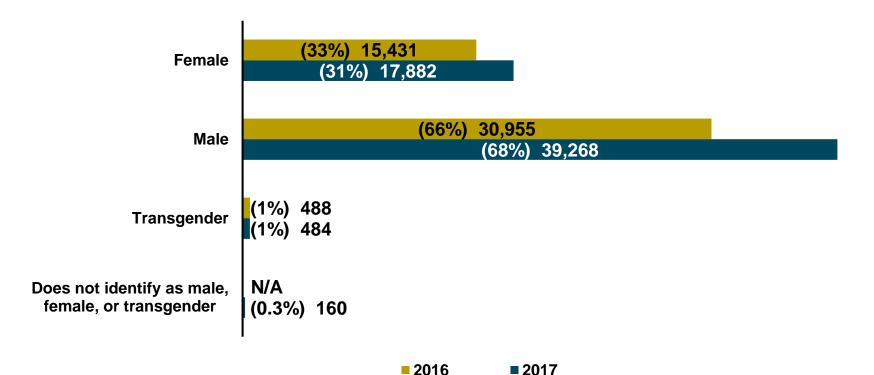
LA CoC excludes Glendale, Pasadena, and Long Beach CoCs

Gender

Geography: LA County

Population: Total (Sheltered and Unsheltered)

Total Homeless Population by Gender Los Angeles County, 2016 - 2017



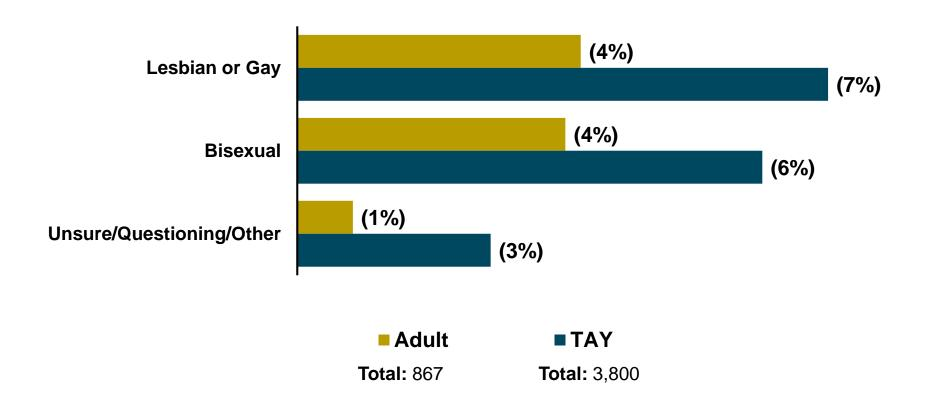
Total: 46,874 **Total:** 57,794

"Does not identify as male, female, or transgender" category was introduced to the Demographic Survey for the first time in 2017 Los Angeles County includes Glendale, Pasadena, and Long Beach CoCs

Sexual Orientation

Geography: LA CoC

Population: Total (Sheltered and Unsheltered) 18+



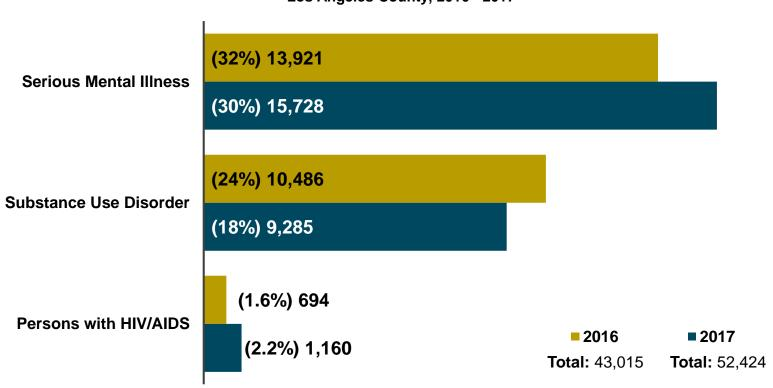
LA CoC excludes Glendale, Pasadena, and Long Beach CoCs

Health Conditions

Geography: LA County

Population: Total (Sheltered and Unsheltered) 18+

Health Conditions, 18+ Los Angeles County, 2016 - 2017



Question asked using response card

Totals for each condition include persons 18 years and older only Los Angeles County includes Glendale, Pasadena, and Long Beach CoCs

Health Conditions

36. Do you have, have you ever had, or has a healthcare provider ever told you that you have any of the following health conditions? Please use the response card.
Problematic alcohol use

- Problematic drug use
- Serious and long continuing mental illness (e.g, depression, bipolar disorder, or schizophrenia)
- Physical disability
- Physical illness (chronic or ongoing)
- HIV / AIDS-related illness
- Severe depression (chronic or ongoing)
- Post-Traumatic Stress Disorder (PTSD)
- Traumatic Brain Injury (TBI)
- Developmental disability
- None of the above
- Declined
- Don't know

Data: HIV and Homelessness

Results from Demographic Survey

2 out of 100 persons ages 18 and over experiencing homelessness in LA have HIV/AIDS (self-reported). (Incidence rate of HIV/AIDS in the County: 24.3 per 100,000 persons)

Significant increases in persons who have HIV/AIDS in SPAs 4, 7, and 8 from 2016 to 2017.

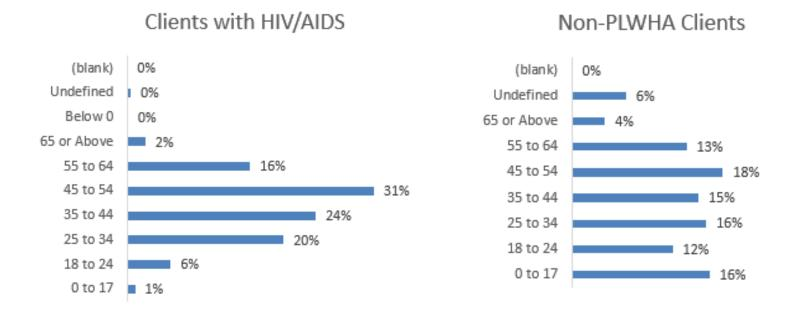
Service Planning Area	2016	2017	% Change
1- Antelope Valley	20 (1%)	32 (1%)	+60%
2- San Fernando Valley	157 (2%)	126 (2%)	-20%
3- San Gabriel Valley	22 (1%)	60 (2%)	+173%
4- Metro LA*	284 (3%)	641 (4%)	+126%
5- West LA	14 (0.3%)	49 (1%)	+250%
6- South LA	102 (1%)	114 (1%)	+12%
7- East LA County*	49 (2%)	24 (1%)	-51%
8- South Bay*	61 (2%)	111 (3%)	+82%
Totals	694 (2%)	1,160 (3%)	+67%

Los Angeles County includes Glendale, Pasadena, and Long Beach CoCs

^{*} Statistically significant change in population of people with HIV/AIDS

Annualized Picture (People on HMIS)

- About 2% of clients on HMIS live with HIV/AIDS. (2,573 out of 122,112)
- 76% are male (v. 54% among non-PLWHA clients)
- 55% are ages between 35 and 54 (v. 33% among non-PLWHA clients)



HMIS Client Data from Los Angeles Homeless Services Authority. (Data period: 12/1/2016 to 11/30/2017)

Shelter Programs for PLWHA

Transitional Housing (205 Beds)

SPA 2

Tarzana Treatment Center – HIV Transitional Housing Program

SPA 4

- Alliance for Housing and Healing Serra Project
- JWCH Institute, Inc. HOPWA
- Project New Hope Residential Care Facilities for the Chronically III
- SRO Housing Corporation HOPWA
- The Salvation Army Bethesda House at Algeria

SPA 7

Whittier Area First Day Coalition – Homelessness Program

Data from Housing Inventory Count (2017), Los Angeles Homeless Services Authority

Shelter Programs for PLWHA

Emergency Shelter (90 Beds)

SPA 4

- First Presbyterian Church of Hollywood Hollywood Winter Refuge
- JWCH Institute, Inc. HOPWA
- SRO Housing Corporation HOPWA

Housing Programs for PLWHA

Permanent Supportive Housing (612 Beds)

- SPA 1: Affordable Living for the Aging Lancaster Shared Housing
- **SPA 3:** Alliance for Housing and Healing CHOISS

SPA 4

- Hollywood Community Housing Corporation Allesandro, Argyle Court, and Hollywood Bungalow Apartments
- Project New Hope Hoover and Nyumba Apartments
- Skid Row Housing Trust Lincoln and Dewey Hotel
- SRO Housing Corporation Eugene Hotel and Rivers Apartments
- SPA 5: Alliance for Housing and Healing CHOISS
- SPA 6: Project New Hope Lockwood, Hoover, and Nyumba Apartments
- **SPA 7:** Alliance for Housing and Healing CHOISS Program
- **SPA 8:** Project New Hope Tripp House

Data from Housing Inventory Count (2017), Los Angeles Homeless Services Authority

Housing Programs for PLWHA

Other Permanent Housing (35 Beds)

SPA 4: SRO Housing Corporation - Rivers Apartment

Data from Housing Inventory Count (2017), Los Angeles Homeless Services Authority

Resources

2017 Homeless Count

http://www.lahsa.org/homeless-count/

- Fact Sheets
- Interactive Data Visualizations
- Data Summary Tables
- GIS Maps with Jurisdictions
- Count Methodology Report
- Special Data Reports
- Other Technical Notes

2018 Homeless Count

Theycountwillyou.org

- Background/Information
- Promotional Materials
- Volunteer Sign Up



Become a volunteer at: theycountwillyou.org



Contact

Data Requests
 datasupport@lahsa.org

 Questions on Homeless Count Methodology jsakota@lahsa.org